

CITY OF SARATOGA SPRINGS

City Council Meeting

Saratoga Springs City Center Saratoga Springs City Center 522 November 13, 2018 Broadway, Saratoga Springs, NY Meeting Room 1

르 Print

6:00 PM

CALL TO ORDER

ROLL CALL

SALUTE TO FLAG

PUBLIC COMMENT PERIOD / 15 MINUTES

PRESENTATION(S):

- 1. Please note: The PUBLIC COMMENT period will begin AFTER the PRESENTATION
- 2. Flat Rock Centre Concept Plan

EXECUTIVE SESSION:

CONSENT AGENDA

MAYOR'S DEPARTMENT

ACCOUNTS DEPARTMENT

FINANCE DEPARTMENT

PUBLIC WORKS DEPARTMENT

PUBLIC SAFETY DEPARTMENT

SUPERVISORS

ADJOURN





People. Purpose. Place.

Flat Rock Park

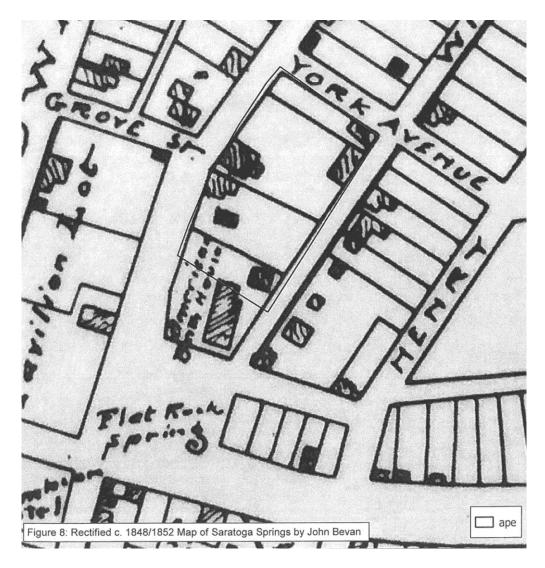
Saratoga Springs, NY 7.17.2018


Existing Site - Aerial





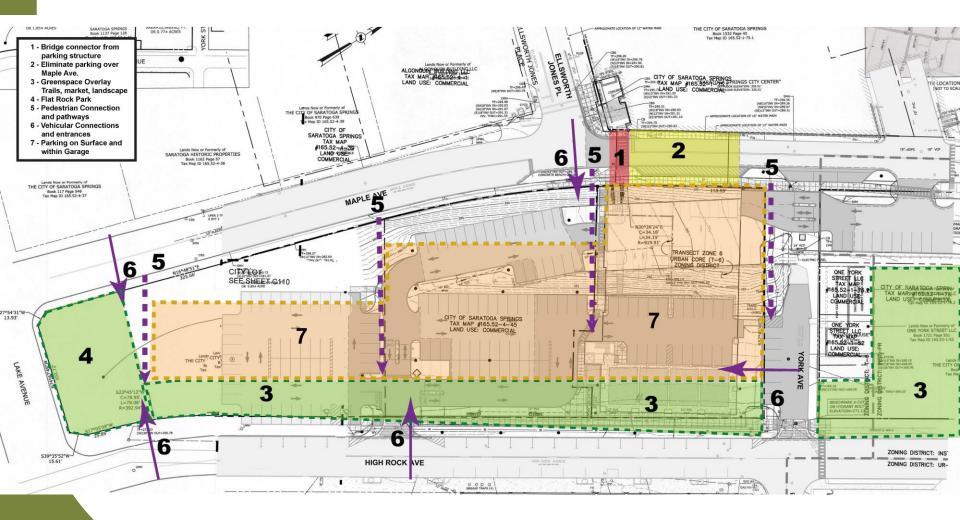




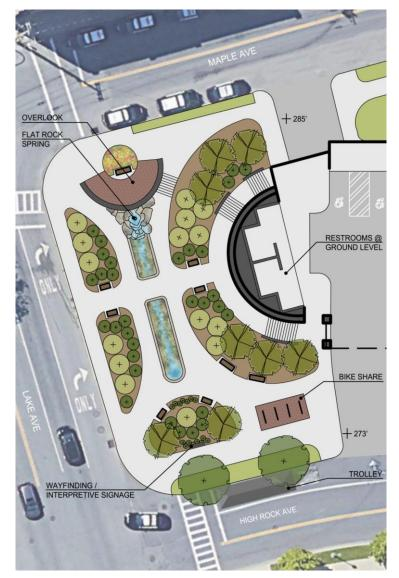




Programming



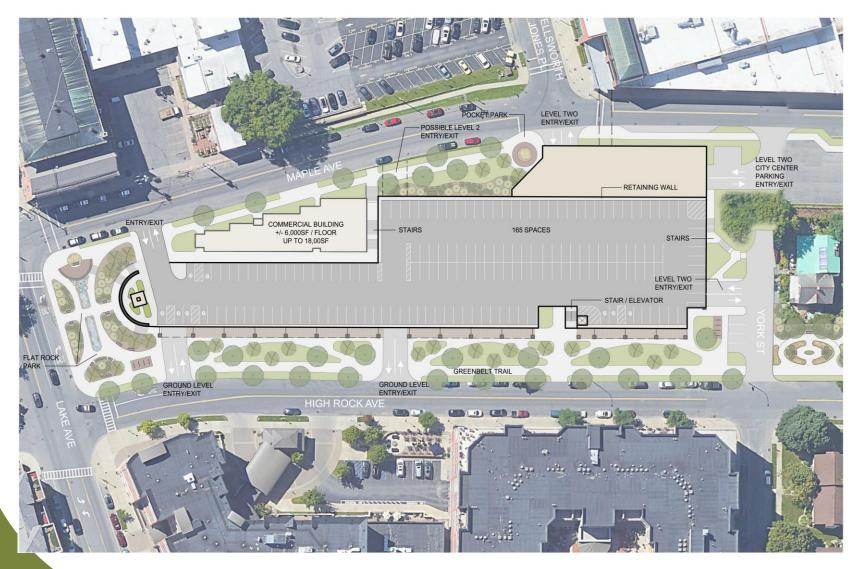
Park Enlargement



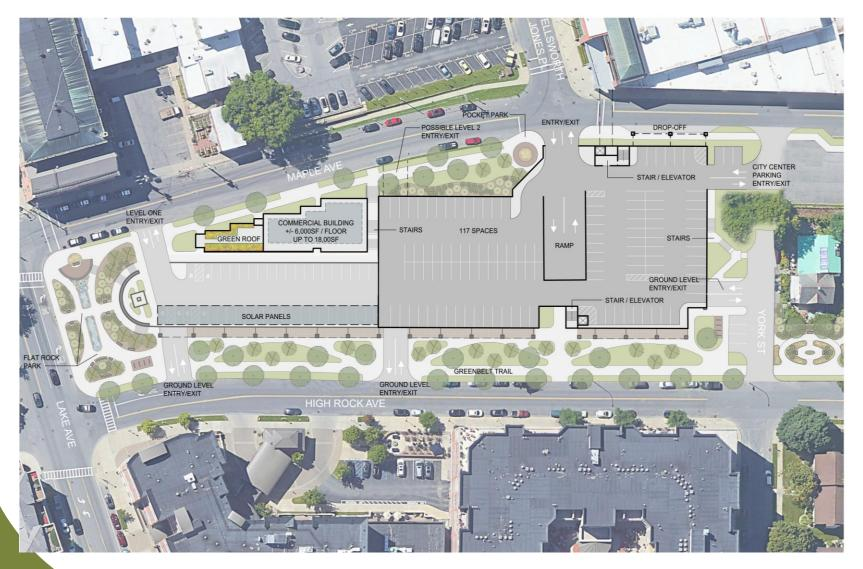
Ground Level Site Plan



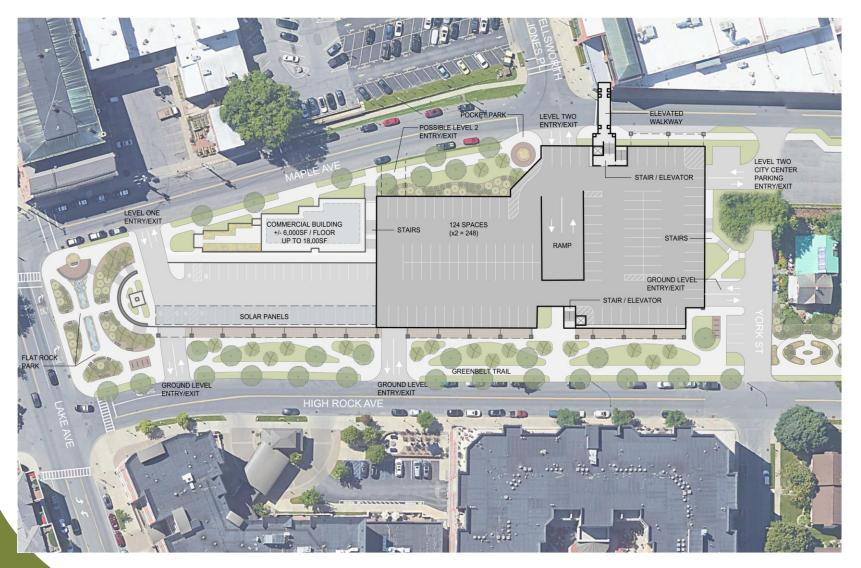
Floor Plan – Level One



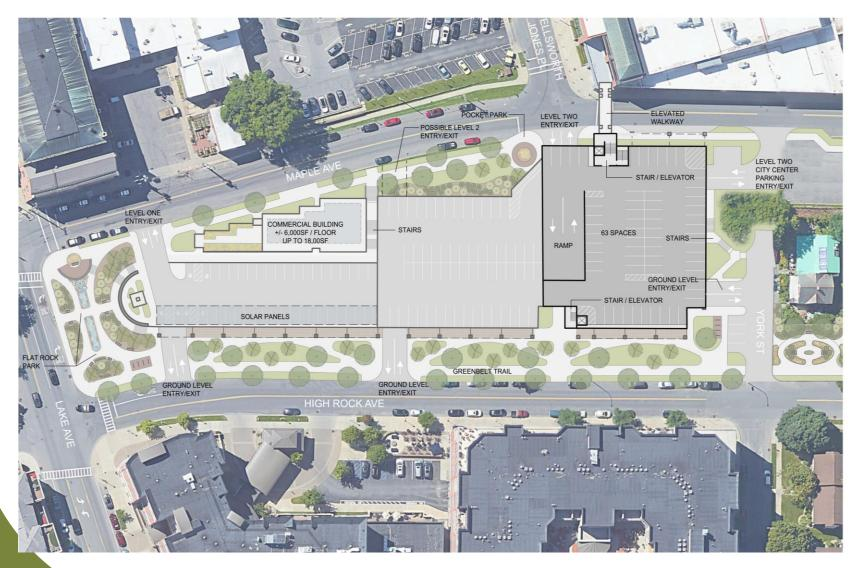
Floor Plan – Level Two



Floor Plan – Level Three & Four



Floor Plan – Level Five



Parking Garage Diagram



754 TOTAL SPACES

Elevations







BRIDGE TO CITY CENTER

COMMERCIAL BUILDING +/-18,000SF -SOLAR ROOF POSSIBLE GREEN ROOF SHARED PARKING STRUCTURE +/- 740 SPACES



View Looking North, Above the 'Saratogian Lot'

PEDESTRIAN BRIDGE THE CITY CENTER

CITY CENTER PARKING STRUCTURE

ADDITIONAL PARKING STRUCTURE - SHARED RAMP WITH CITY CENTER



COMMERICAL BUILDING - 6,000SF / FLOOR (UP TO 18,000SF) - GREEN ROOF & SOLAR ON ROOF & CAR PORTS

View from the West, Over City Hall



View Looking N.W. from the Corner of Lake Ave and High Rock Ave







People. Purpose. Place.

Flat Rock Park


Saratoga Springs, NY 7.17.2018


Existing Site - Aerial















Programming




Park Enlargement




Ground Level Site Plan




Floor Plan – Level One




Floor Plan – Level Two



Floor Plan – Level Three & Four



Floor Plan – Level Five



Parking Garage Diagram



754 TOTAL SPACES

Elevations







BRIDGE TO CITY CENTER

COMMERCIAL BUILDING +/-18,000SF -SOLAR ROOF POSSIBLE GREEN ROOF SHARED PARKING STRUCTURE +/- 740 SPACES



View Looking North, Above the 'Saratogian Lot'

PEDESTRIAN BRIDGE THE CITY CENTER

CITY CENTER PARKING STRUCTURE

ADDITIONAL PARKING STRUCTURE - SHARED RAMP WITH CITY CENTER



COMMERICAL BUILDING - 6,000SF / FLOOR (UP TO 18,000SF) - GREEN ROOF & SOLAR ON ROOF & CAR PORTS

View from the West, Over City Hall



View Looking N.W. from the Corner of Lake Ave and High Rock Ave

